



well-used loved potential festival unused imaginative adaptive communal hidden sub-optimized wildlife eroded integrated neighborhood amenity fragile engaging unprotected unused imaginative sub-optimized hidden sub-optimized neighborhood diversity shabby rough isolated unprotected enticing green

connected transformative playful cared-for layered maintained communal mealthier landscaped nature preserve urban oasis protected refuge pleasant Will atlanta's natural playground self-supporting community iconic natural jewel



Open entire park to a broader range of users while protecting the natural environment.



Integrate environmental sustainability measures throughout the park.



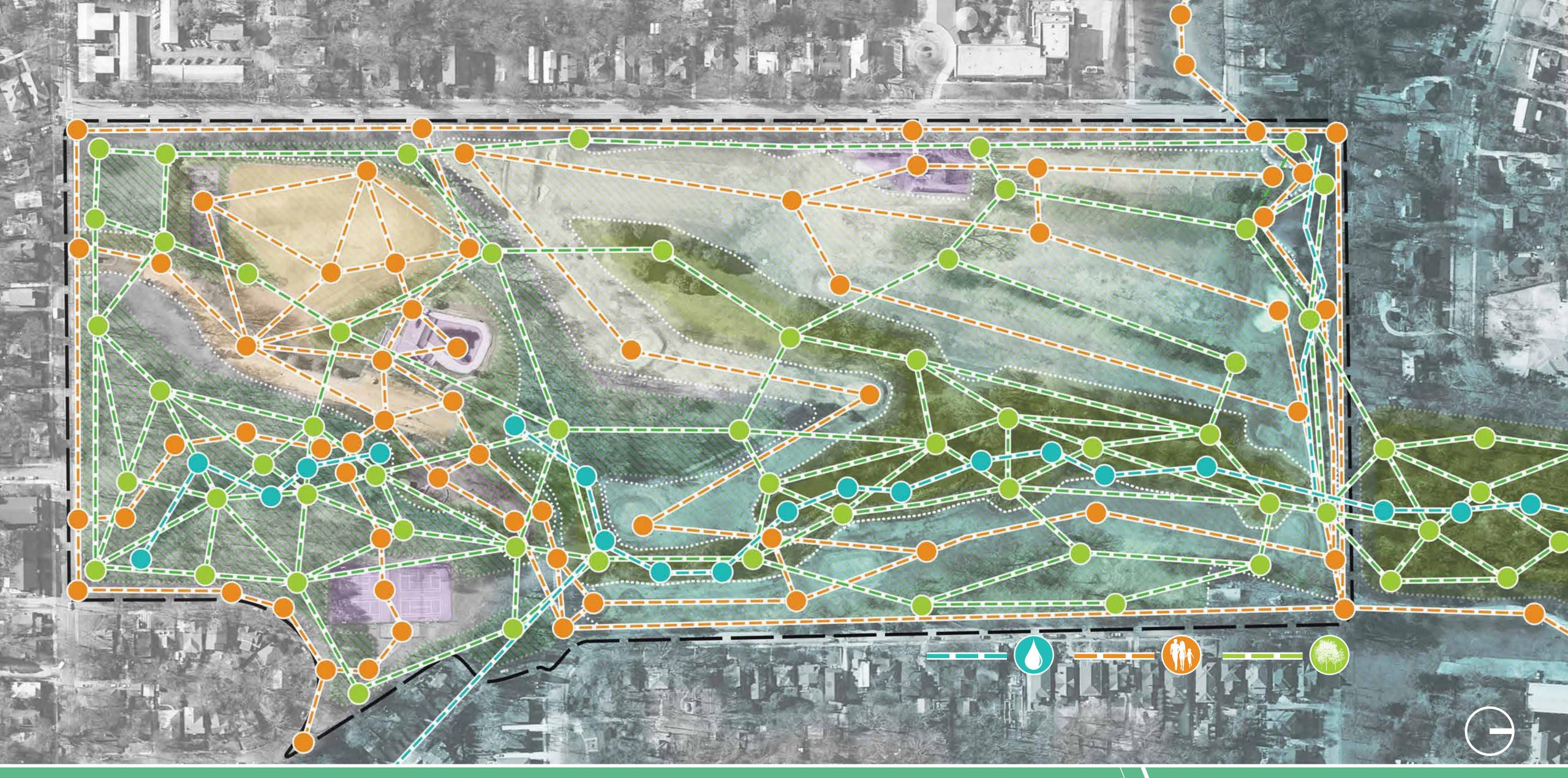
Celebrate Candler
Park's rich history and
community character.



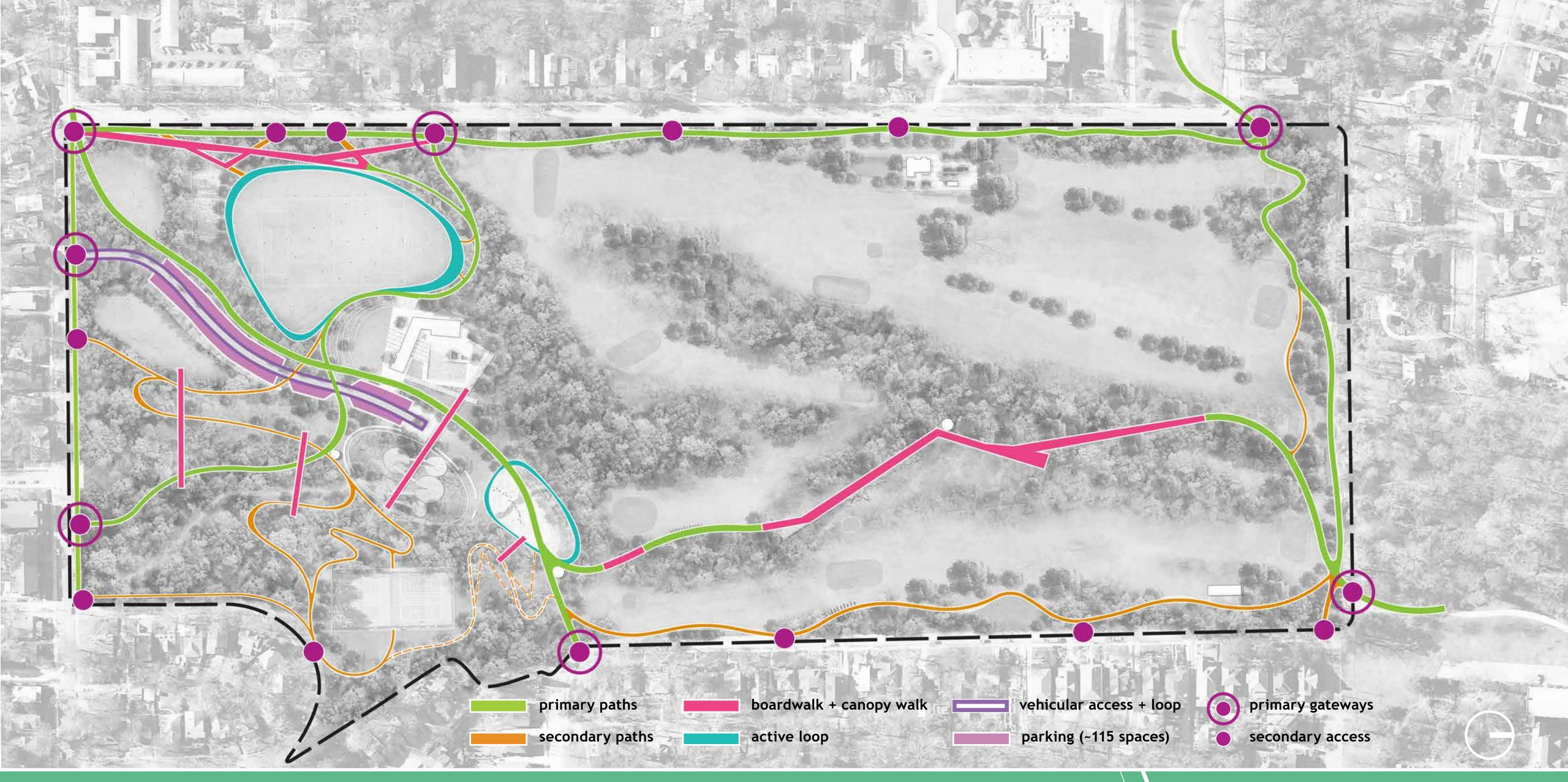
Incorporate play throughout the park.




Develop educational opportunities within the park.



candler park today \ overlapping habitats



the vision \ circulation and access



the vision \ a plan for today and the future



the vision \ a plan for today and the future





the vision \ engaging the natural habitat





the vision \ the beaverwalk




























the vision \ Atlanta's Natural Place to Play

CANDLER PARK vision plan update




the vision \ Atlanta's Natural Place to Play












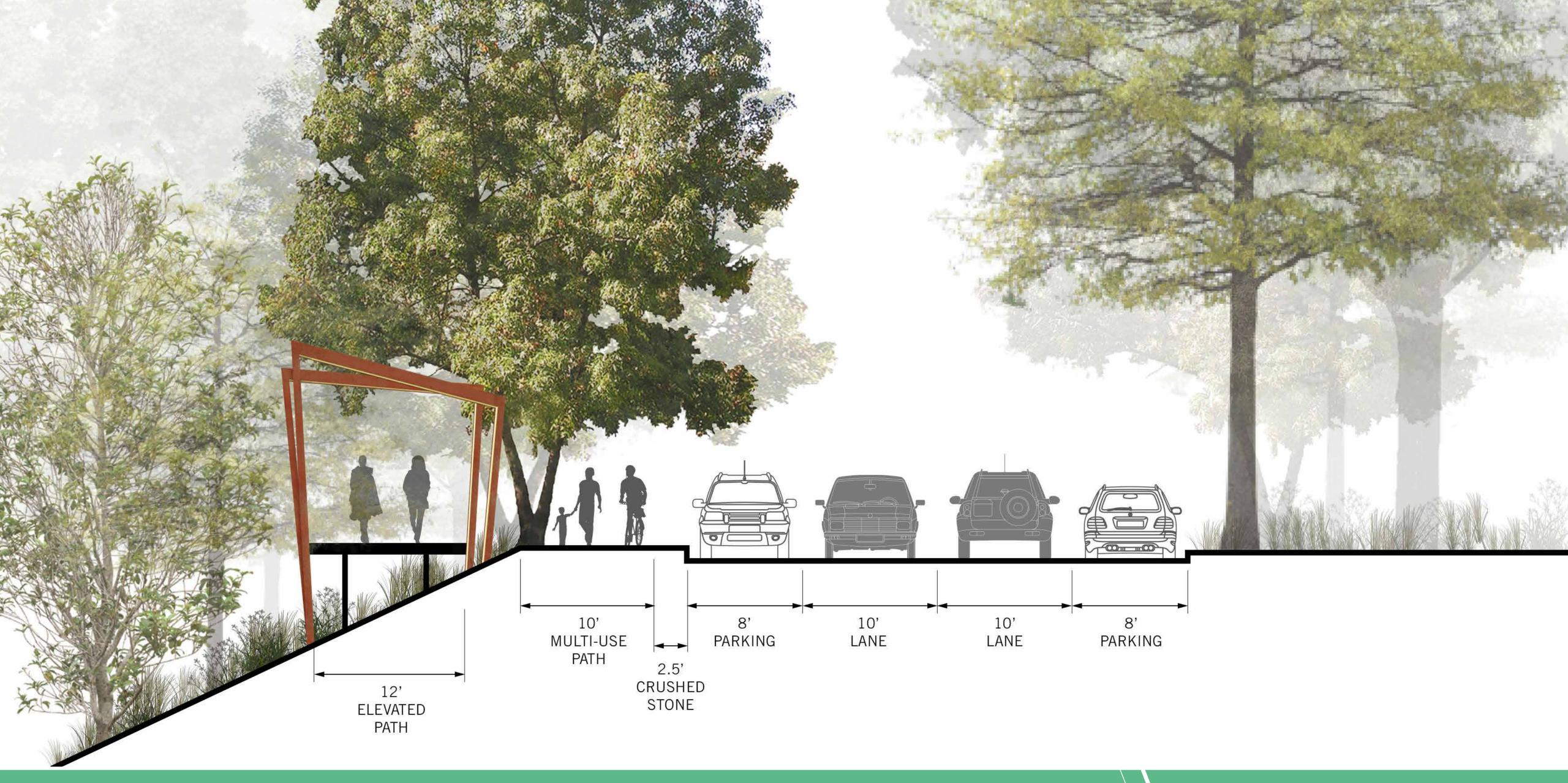




the vision \ connect people to one another









materials



wood decking



corten



wood seating



concrete site walls



cable railing



stone walls



permeable paving




crushed stone

planting



paw paw



shortleaf pine



virginia sweetspire



dwarf st. john's wort



redbud



american beech



switchgrass



flag iris



flowering dogwood



white oak



piedmont azalea



goldenrod



southern magnolia



ironwood



blackberry



elderberry



key projects

- 1. the beaverwalk
- 2. amphitheater
- 3. the pond
- 4. the cliffs
- 5. active lawn
- 6. the beach
- 7. entry drive + parking
- 8. candler park drive
- 9. golf course
- 10. clubhouse renovation
- 11. poolhouse + pool renovation
- 12. primary paths
- 13. secondary paths + trails



total area: ~64,000 sf

project to include:

- concrete paving on grade, 12' average width (~11,000 sf)
- wood boardwalk with built-in seating and observation areas (~17,500 sf)
- cable railing as needed
- overlook structure
- wooden bird perches
- signage + wayfinding
- lighting



the amphitheater

total area: ~17,000 sf

project to include:

- grading to incorporate terraced
 seating with low walls
- stairway connection
- custom stage with permeable
 paving or resilient lawn surfacing
- signage + wayfinding
- lighting



total area: ~35,000 sf

project to include:

- remove underground pipe and daylight stream
- wooden bridges / boardwalks
 with custom lily pad play areas
- natural play elements
- rain garden planting
- concrete seating and retaining walls
- site furnishings as needed
- signage + wayfinding
- lighting



total area: ~40,000 sf

project to include:

- elevated wood boardwalk / observation area, 12' minimum width (~15,000 sf)
- custom corten steel "bramble" as wayfinding gateway
- cable railing as needed
- concrete paving on-grade / ADA
 connections to park (~5,000 sf)
- integrated hillside seating
- planting + erosion control
- lighting



the active lawn

total area: ~107,000 sf

project to include:

- re-grading existing lawn to mitigate stormwater issues
- reseeding lawn area (~95,000 sf)
- crushed stone, ADA accessible loop around lawn (~12,000 sf)



the beach

total area: ~30,000 sf

project to include:

- remove underground pipe and daylight stream
- runnel feature
- natural play elements
- crushed stone paths, sand and/or other permeable surfacing
- concrete seatwalls
- stream buffer restoration and native planting
- signage + wayfinding
- lighting



entry drive + parking

total area: ~55,000 sf

total parking spaces: ~115

project to include:

- remove and pull back existing parking
- replace parking with permeable pavers or grass-crete
- crushed stone area for events,
 picnicking, and grill-stations
- signage + wayfinding
- lighting



Candler Park Drive

total area: ~65,000 sf

project to include:

- road diet to incorporate
 minimum 6' path along Candler
 Park Drive
- restriping, new crosswalks, and art feature
- invasive species management and replanting along edge of Candler Park
- signage + wayfinding
- lighting



golf course

total area: ~950,000 sf

project to include:

- golf course hole
 realignment per masterplan
 recommendations
- implementation of meadow
 planting in strategic areas along
 edges to reduce mow area
- long-term incorporation
 of frisbee golf baskets for
 alternative use of course




clubhouse renovation

total area: ~42,000 sf

project to include:

- interior renovation of existing golf clubhouse to incorporate club rental, cashier area, concessions, ADA restrooms, and lower level to include locker room as well as community meeting space
- addition of outdoor gathering and viewing terrace / event space and concessions pavillion
- improved putting green



poolhouse + pool renovation

total area: ~35,000 sf

short-term project to include:

- full exterior and interior
 renovations of existing facility
- ADA, year round restrooms
- small pavillion to connect amphiteather with poolhouse

long-term project to include:

- future LEED or Living Building
 Challenge certified poolhouse
- zero entry and 5-lane lap pool
- lockers, concessions, dining terraces, and community room

CANDLER PARK vision plan update

key projects \ poolhouse + pool renovation



primary paths

total area: ~35,000 sf

project to include:

- minimum 12' ADA path for primary walkways
- detectable warning pavers
 along intersection/edges of
 vehicular access and roadways
- bridge adjacent to the pond
- signage + wayfinding
- lighting

note: it is recommended that the two paths be phased accordingly to allow access to the park's core.



secondary paths + trails

total area: ~330,000 sf

project to include:

- width varies, to be a maximum of 10' where there are seating areas or overlooks, and a minimum of 3' for foot-trails
- crushed stone or other
 permeable surfacing
- grading as required

note: it is recommended that the paths and trails be phased accordingly to maintain access to the park.

key projects \ secondary paths + trails





